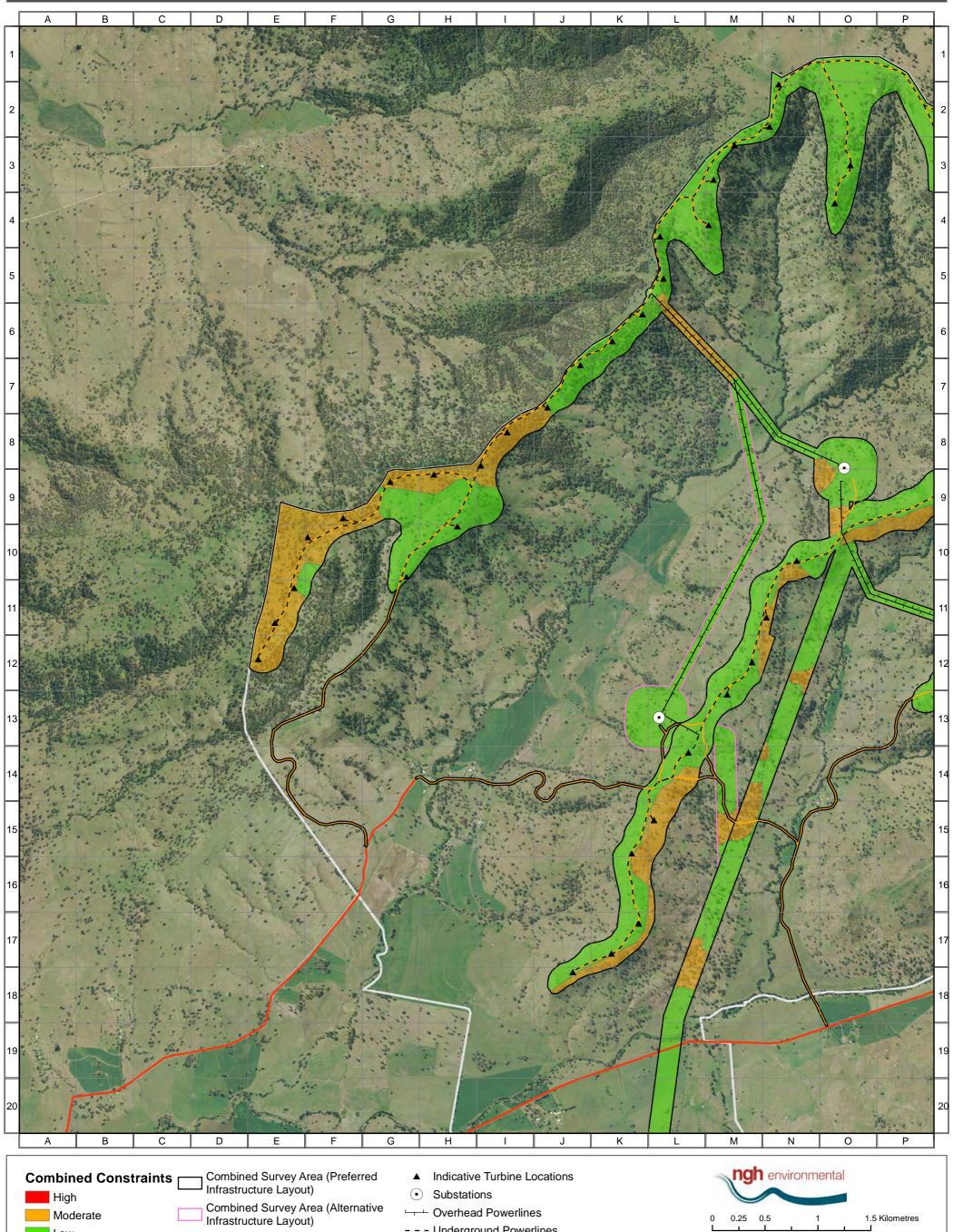
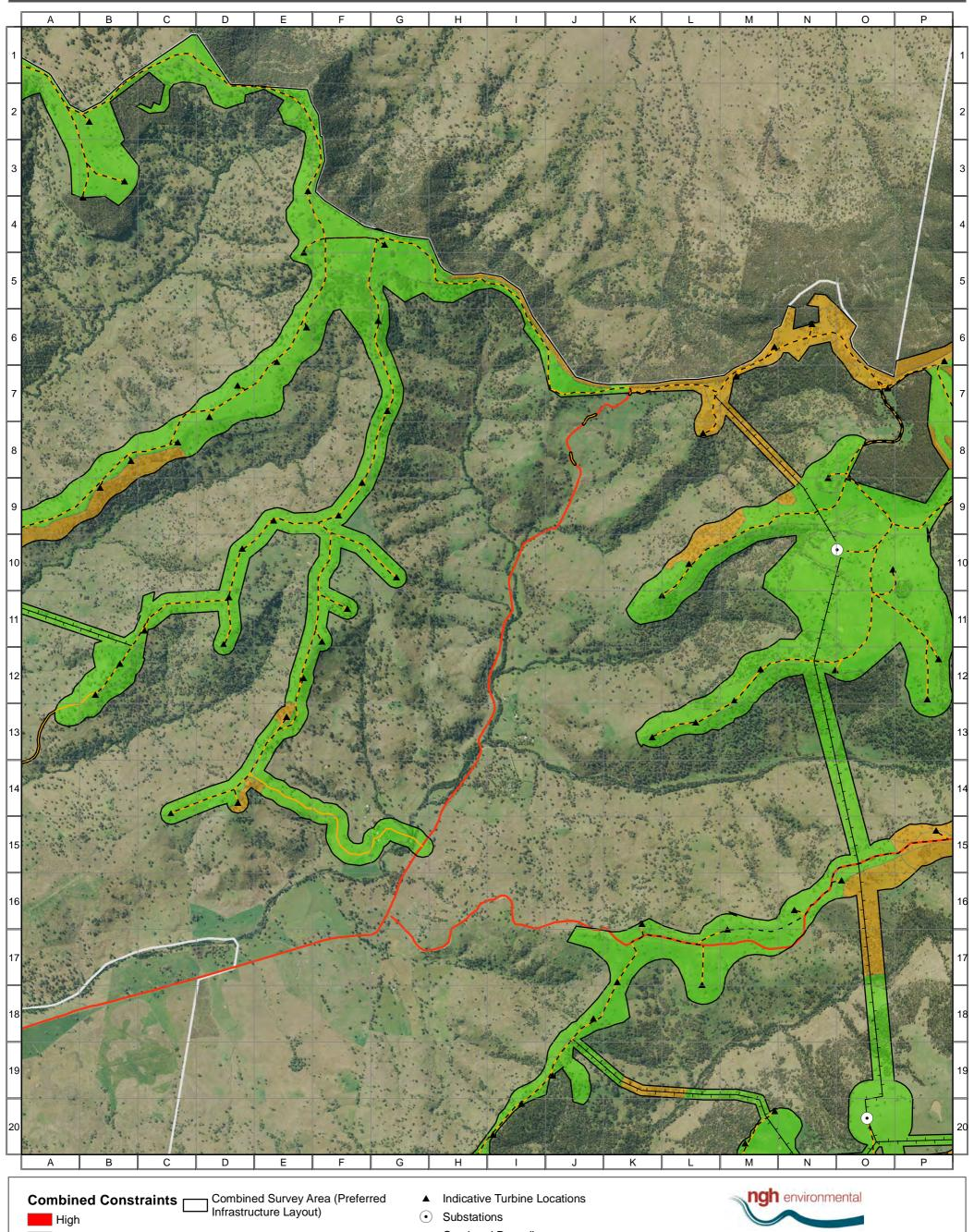
4777 - Liverpool Range (WF Study Area, Map 1) - Combined Flora and Fauna Constraints

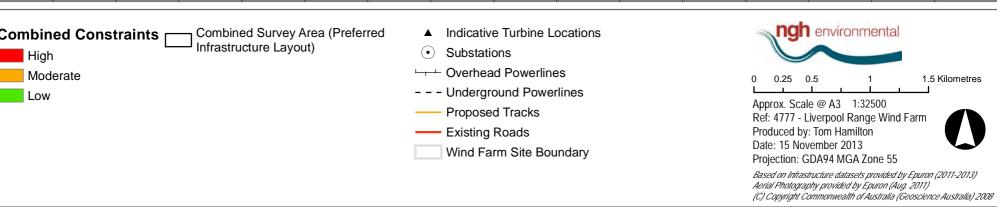




Approx. Scale @ A3 1:32500 Ref: 4777 - Liverpool Range Wind Farm Projection: GDA94 MGA Zone 55

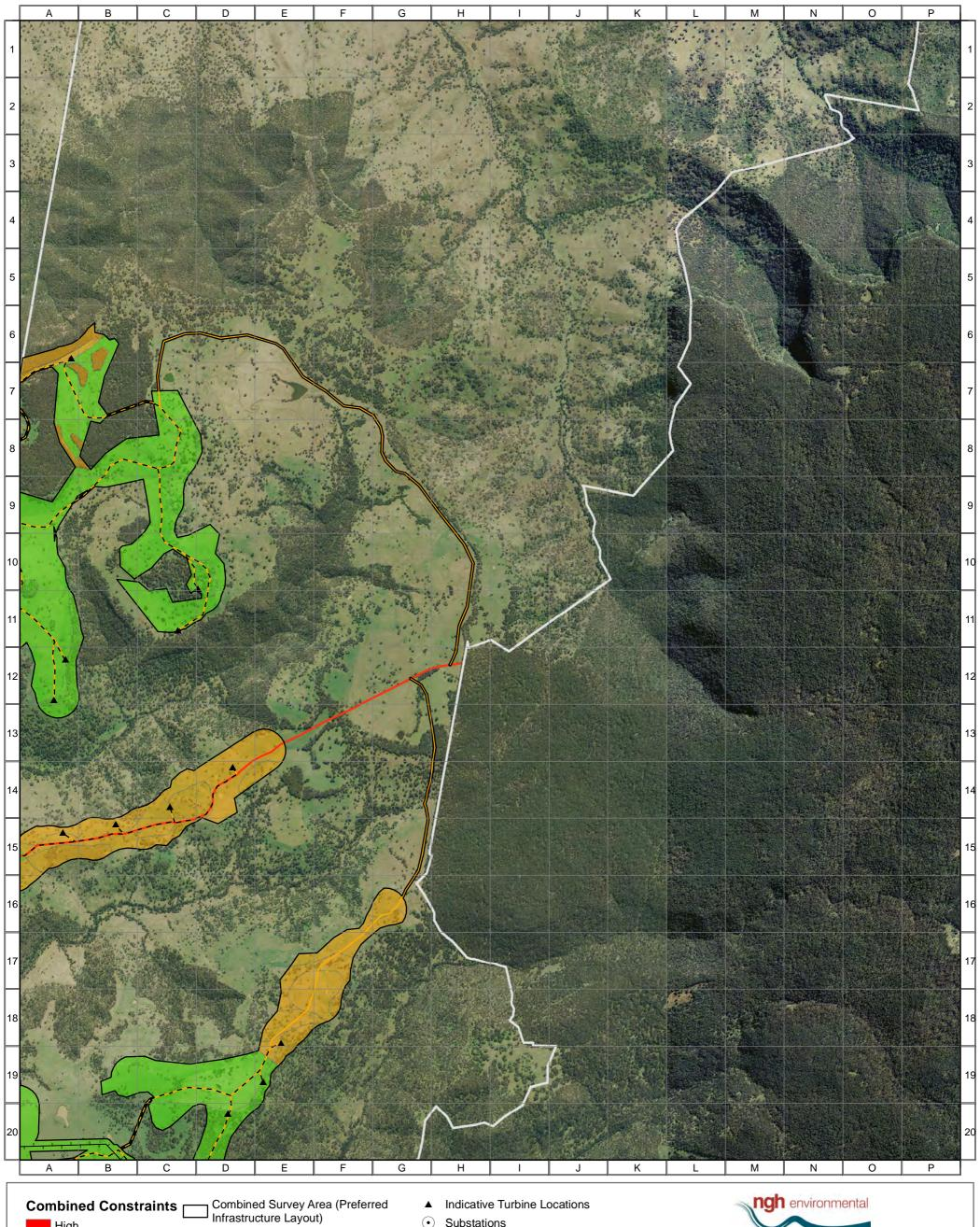
4777 - Liverpool Range (WF Study Area, Map 2) - Combined Flora and Fauna Constraints




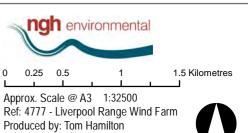


1.5 Kilometres

4777 - Liverpool Range (WF Study Area, Map 3) - Combined Flora and Fauna Constraints

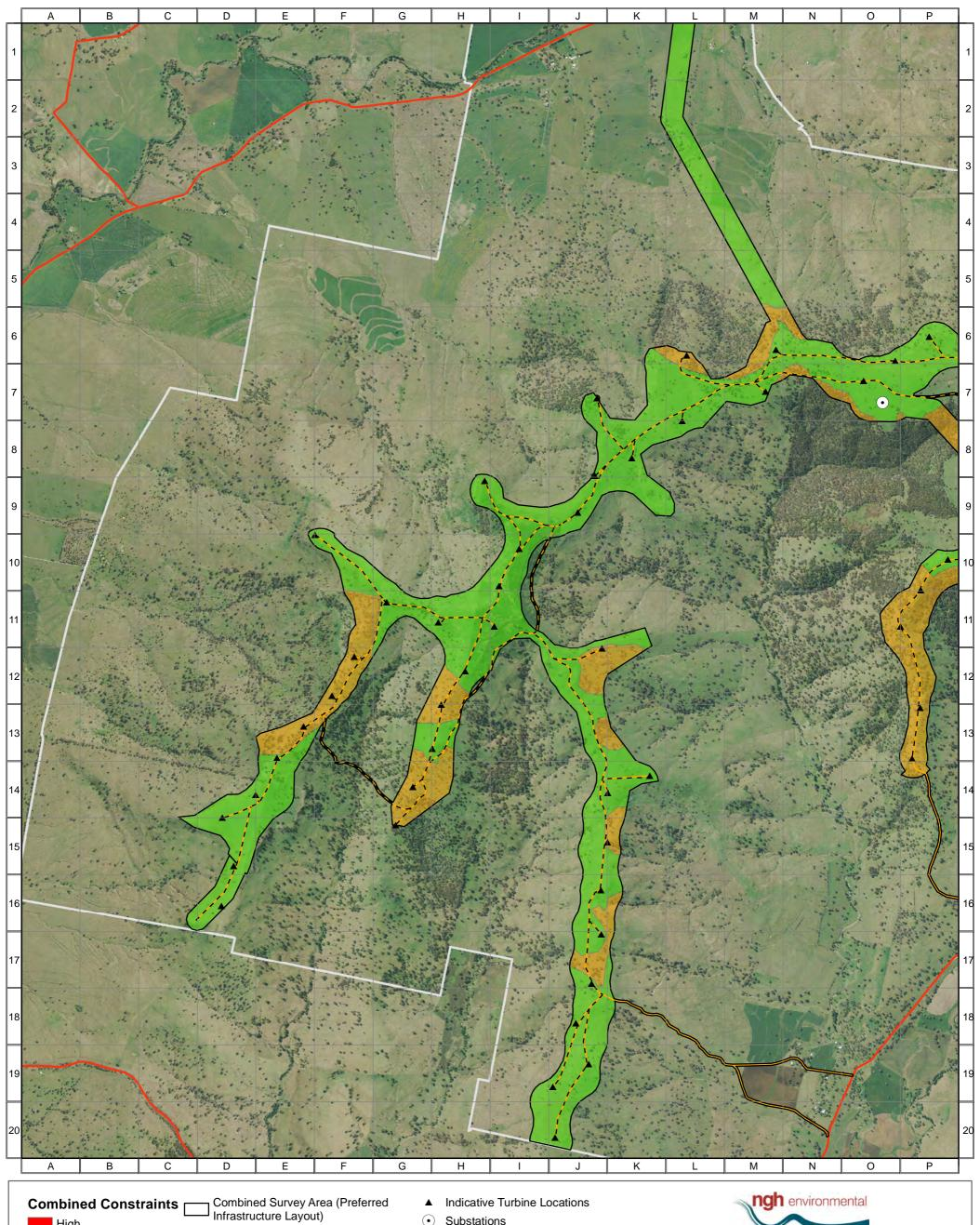





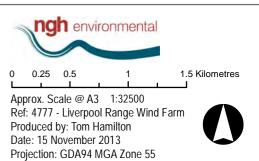


Date: 15 November 2013
Projection: GDA94 MGA Zone 55
Based on Infrastructure datasets provided by Epuron (2011-2013)
Aerial Photography provided by Epuron (Aug. 2011)
(C) Copyright Commonwealth of Australia (Geoscience Australia) 2008

4777 - Liverpool Range (WF Study Area, Map 4) - Combined Flora and Fauna Constraints







Based on Infrastructure datasets provided by Epuron (2011-2013) Aerial Photography provided by Epuron (Aug. 2011) (C) Copyright Commonwealth of Australia (Geoscience Australia) 2008

4777 - Liverpool Range (WF Study Area, Map 5) - Combined Flora and Fauna Constraints

